## North America

**Learning Objective:** 

To investigate and compare climates in North America.





Is it hot or cold?

Is it dry or wet?

Is it Arctic or desert?

North America has lots of different climate zones because the continent is so large.

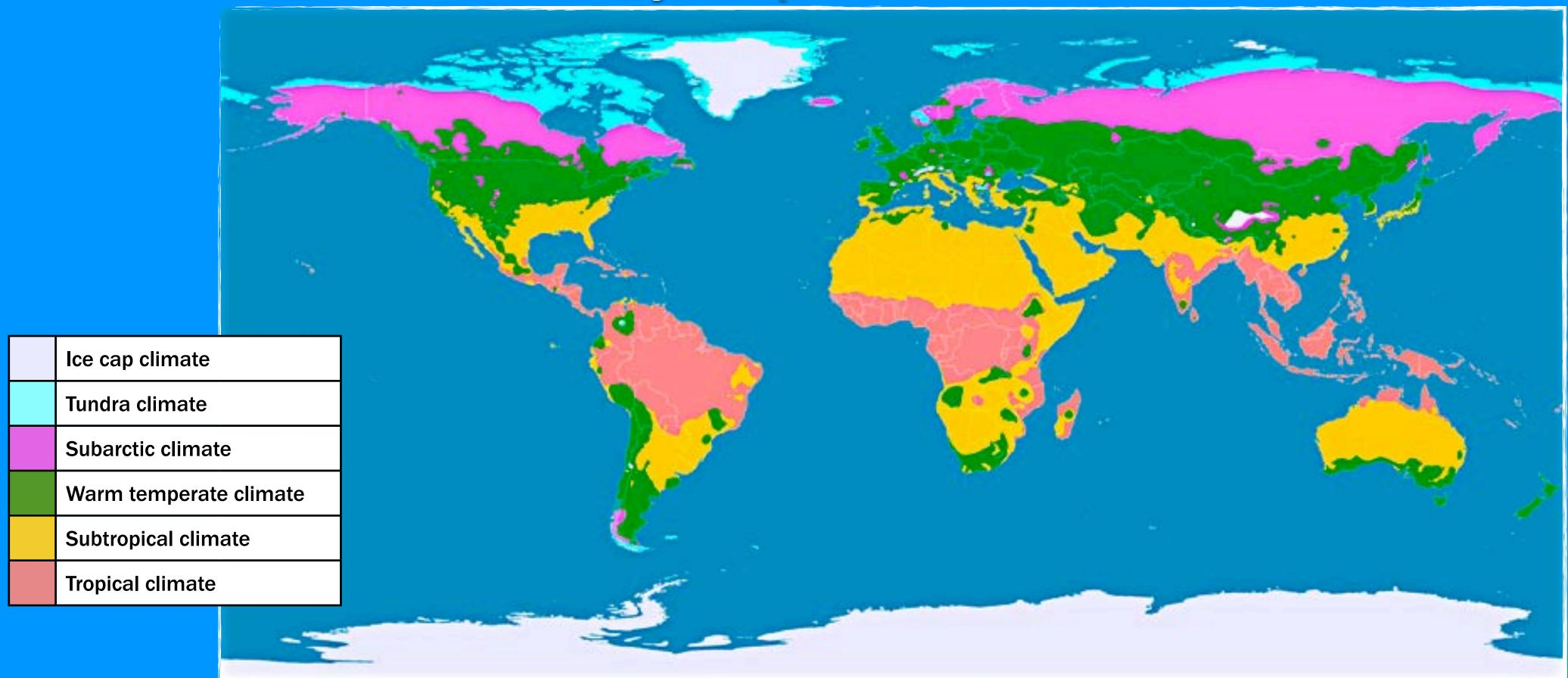


Where would you expect the hottest and coldest parts of the continent to be and why?



Countries with a tropical climate are generally the hottest whereas those with an ice cap or tundra climate are the coldest.

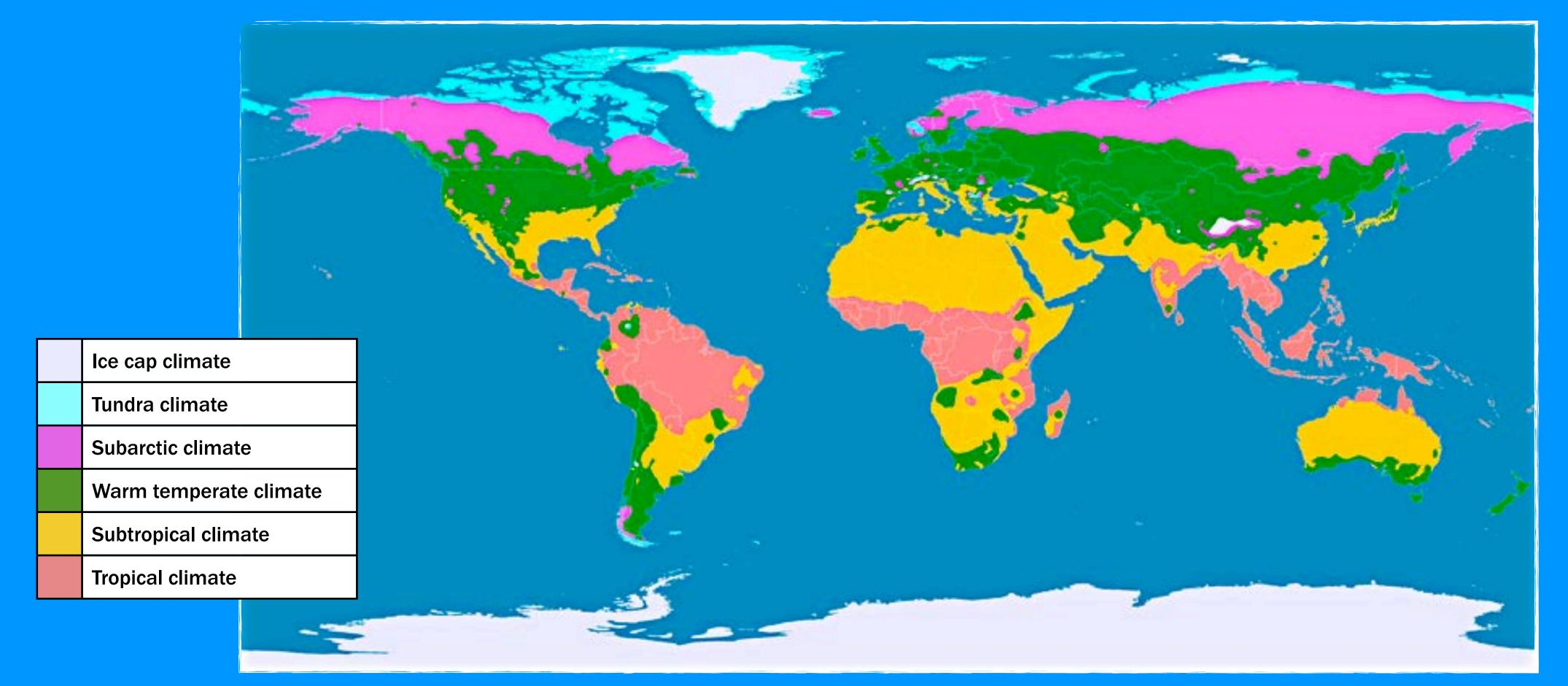
Were your predictions correct?



Can you see any patterns to the different climate zones?

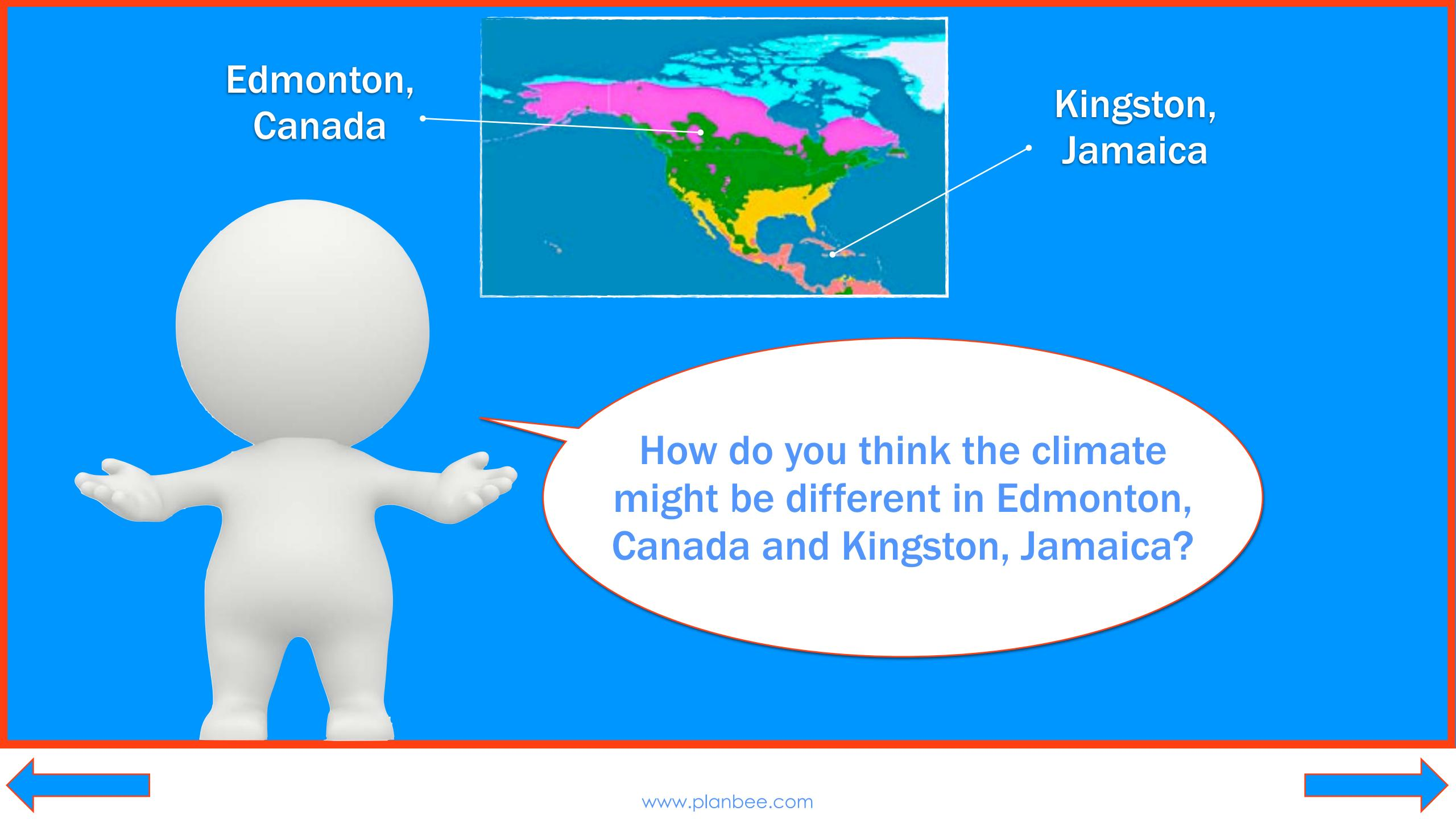
Why do you think this is?

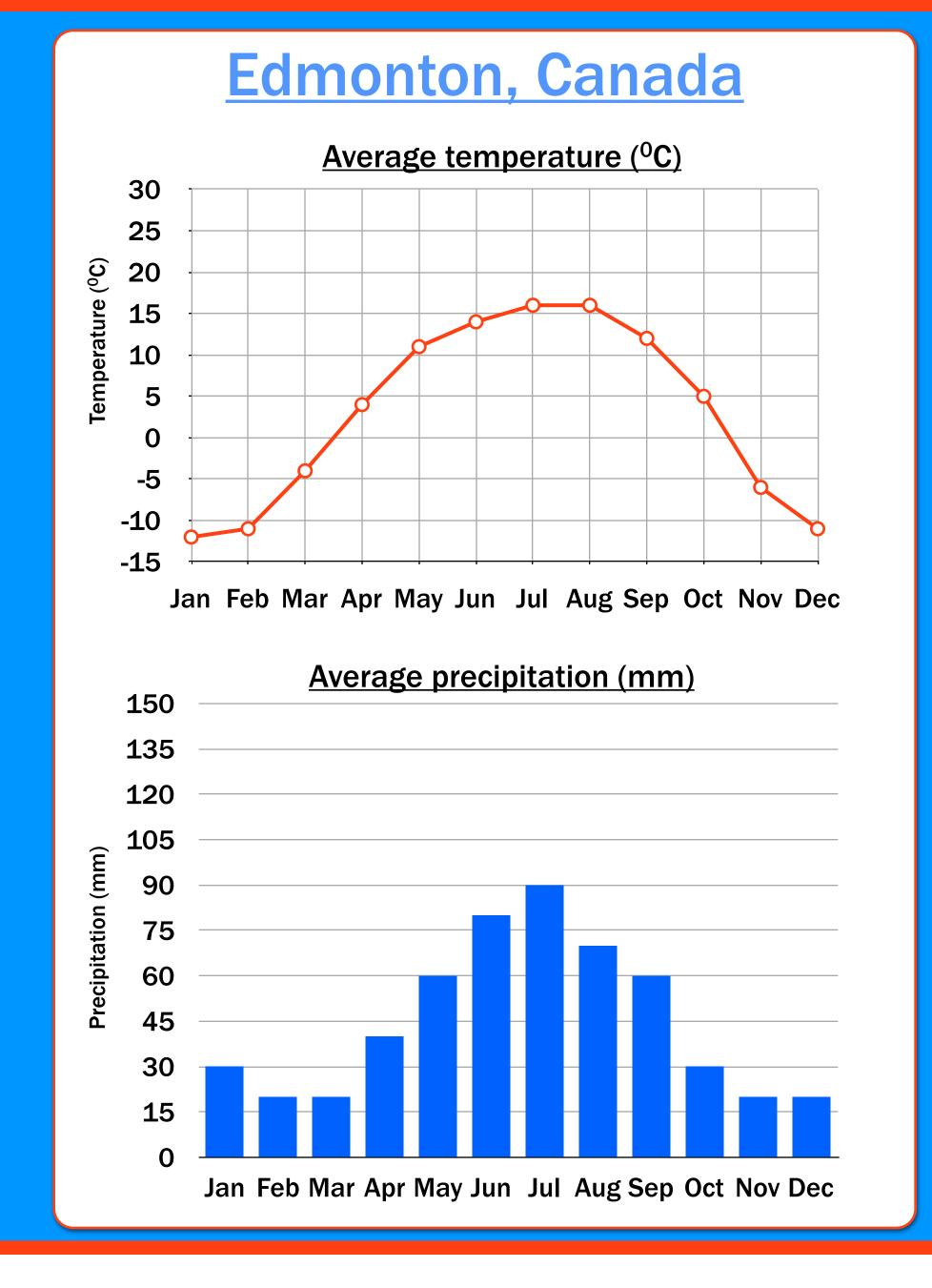
Generally speaking, the countries nearest to the equator are the hottest. Then, as you get further north or south towards the poles, the climate becomes much colder.

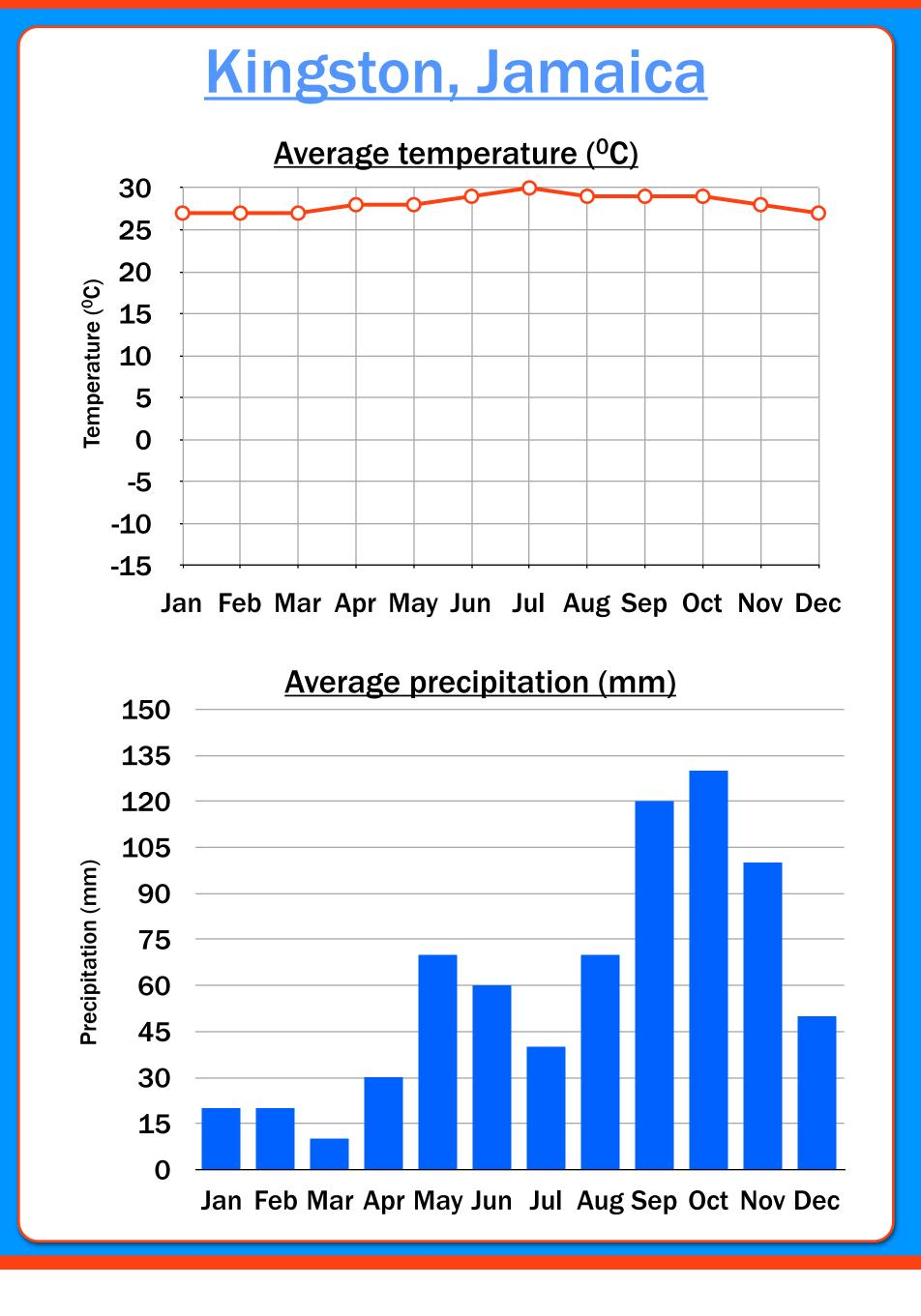


These are very general climate zones. There can be big differences within each climate zone, depending on where in the world you are.










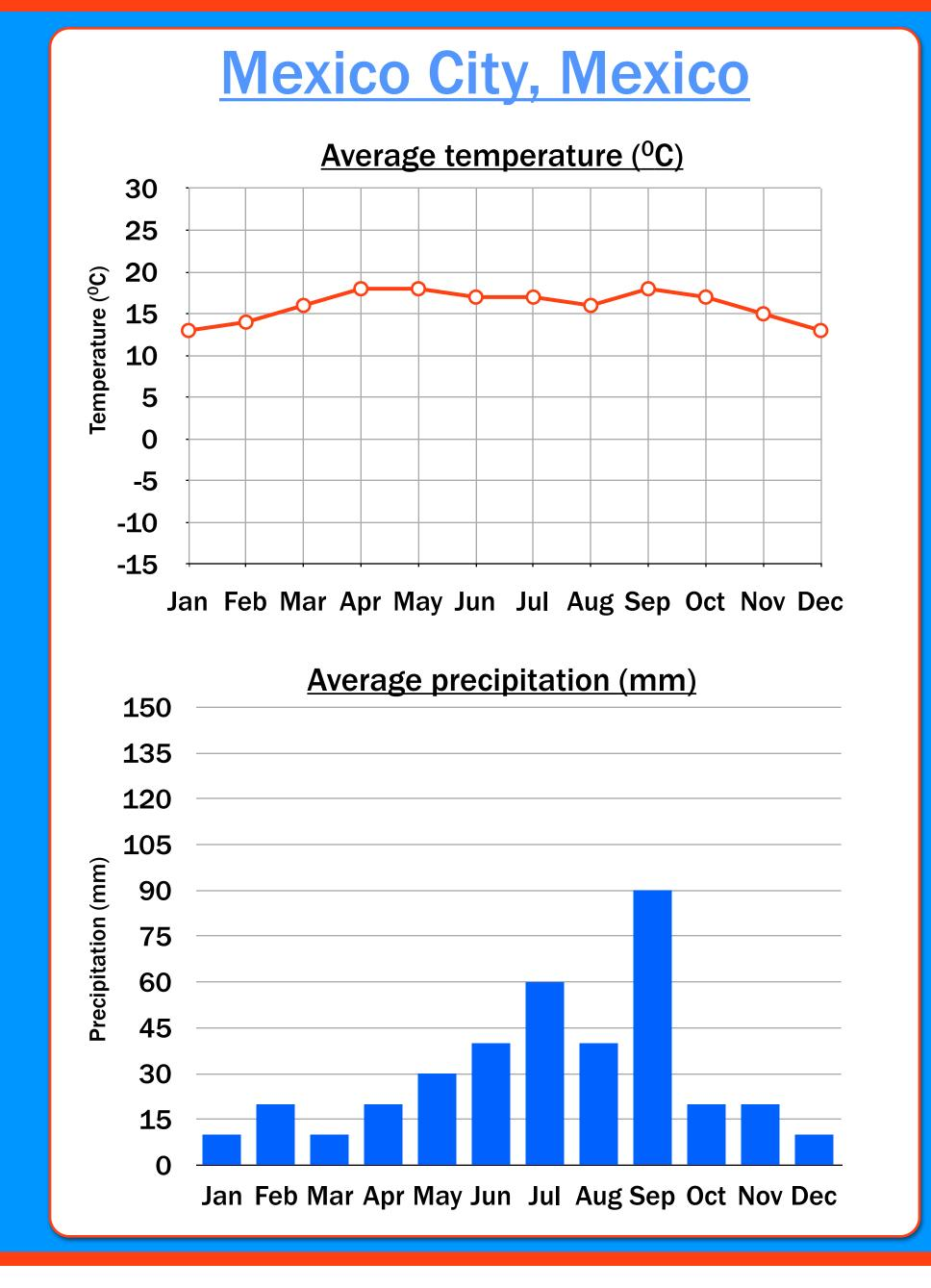
Mexico City,
Mexico

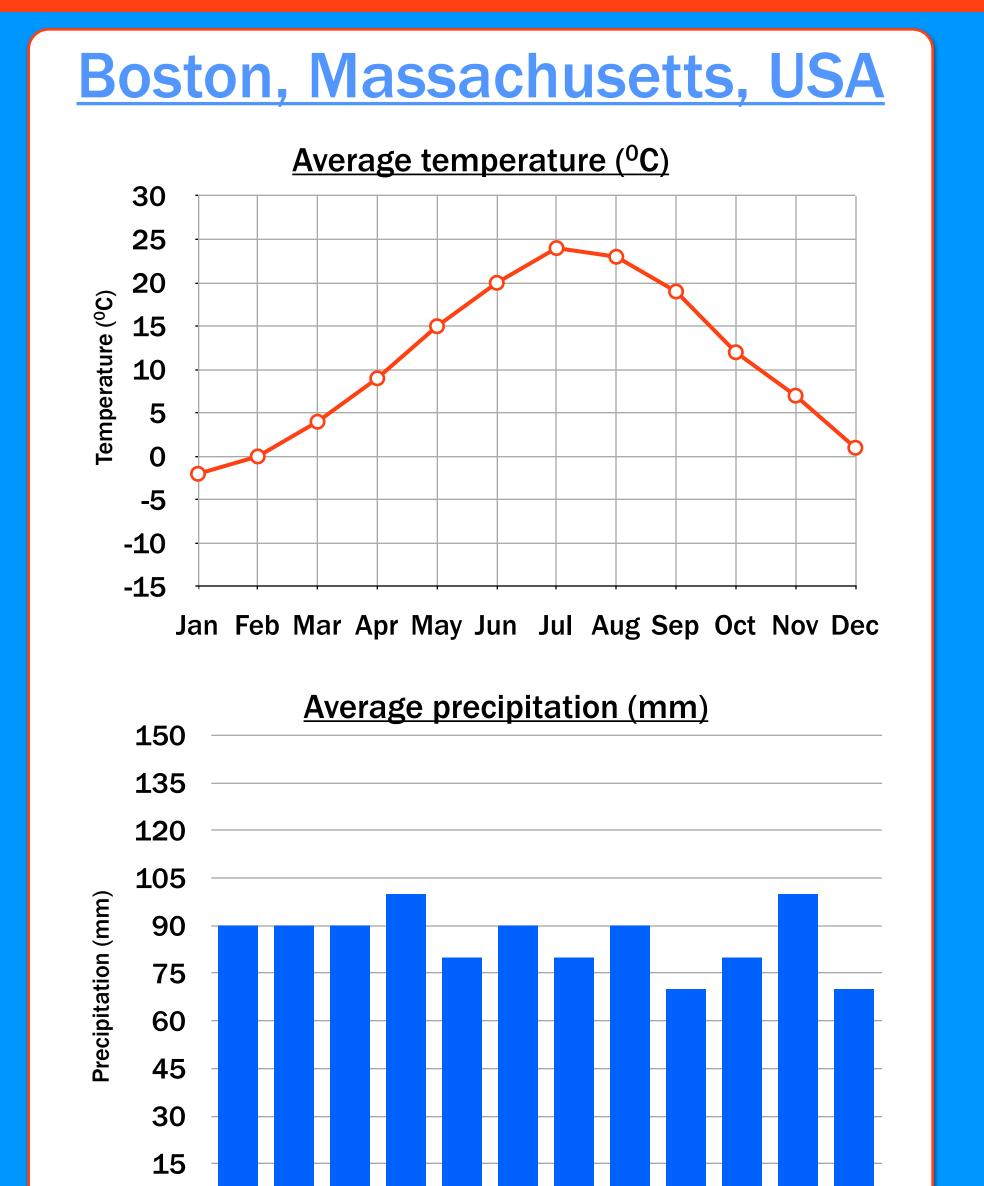


Boston,
Massachusetts,
USA

How do you think the climate might be different in Mexico City, Mexico and Boston, Massachusetts, USA?







Jan Feb Mar Apr May Jun Jul Aug Sep Oct Nov Dec